

YOSEMITE NATURE NOTES



EL CAPITAN, YOSEMITE VALLEY —Ansel Adams



Sugar Pine Forest, Yosemite National Park (Photo by Van Name, courtesy of Emergency Conservation Committee)

Yosemite Nature Notes

THE MONTHLY PUBLICATION OF

THE YOSEMITE NATURALIST DIVISION AND THE YOSEMITE NATURAL HISTORY ASSOCIATION, INC.

G. D. Gallison, Assoc. Park Naturalist

endent D. H. Hubbard, Park Naturalist k Naturalist W. C. Bullard, Asst. Park Naturalist R. W. Carpenter, Park Naturalist (Trainee)

VOL. XXXVI

JANUARY 1957

NO. 1

A SIERRA TRAIL

By Gerald O. Mayland

Across the stream a deer trail beckons one to explore. Dense mature red firs, straight as a shalt of light, grow to great heights. Standing with dignity, these trees with mellow, weathered bark, seem ageless. Signs of a trail are disappearing as the trees heal the wound made by the trail axe. Further on a whole group of red fir rest on the ground. The huge crater produced by the root system as the tree topples is auite large and deep. The roots are still clinging to the rocks and soil that once was the foundation of the tree. The thick red bark lay in a loose row along the sides of the fallen giants and here many young trees, uniformly branched, begin their life.

Snow is refusing to melt in little patches and only a trickle of water wanders on to join the brook. The wind stirs the needles on the downswept branches of fir and the sound of the brook invades the solitude that has closed in the forest. The trail disappears and the noisy brook is the guide. Through a clearing rocks and a knoll are observed. A patchwork of flowers, tiny blossoms that barely clear the ground, pinks, blues, yellows, and whites, some plain, others with stripes on their petals, as if painted by an artist, covers this knoll.

Many birds make up the forest choir. Their song is distant and sometimes overhead. The western tanager, scarlet, yellow and black, is seen as is the popular robin. Many sparrows of different species are present. The red-breasted nuthatch frequents the firs in search of food.

A lonely twisted gnarled pine grows atop a barren rock. Barely 2 feet in height, it seems to challenge the weather and the wind to unseat it. The trunk of the tree disappears into a crevice in the rock. On higher ground, a shearing off of rock is more evident and solid wavy sheets roll upward to form the massive knoll. At the base of the rock a spring trickles forth to add its water to the brook. Near the spring many old trees have fallen. All that remains of some is a shattered stump and broken branches; half naked of bark, they lie solitary and still.

now and lazy little pools of water eddy near the rocks. Trout can be seen in their clear depths. Motionless one moment, they burst forth the next in a display of speed and color. At times the fish stay fixed in one position while the stream carries their food to them. A gust of wind in mid-afternoon ripples the water in the still places. The dead branch of a tree comes crashing down, disturbing the scene. A half-submerged log serves as a bridge to cross the stream.

Scarcely 50 feet from the stream grows a startling red flower. About 9 inches high and colorfully stout, it has bell-shaped flowers clasped about its stem. A halo of scales forms its crown—a snow plant so striking and so becutiful, it grows apart from any of its own kind. It is unusual to see a flower with stem and blossom all one color.

The young trees near the stream have dried grass and twigs wedged in their tiny branches. The spring thaw has swept the stream bank of its litter and only the little trees stand in its path.

The blue of the sky above, the green of the grass along the stream, the brown of the matted forest floor, and the varied colors of the rocks in the water all blend together to make a scene restful to the eye and calming to the soul.

Farther up the mountain is a stream bed long since dry, with only sand, gravel and polished rocks to indicate its path. The trail becomes difficult in the dense manzanita and brush. Finally it emerges on a high plateau, so still and tranguil amidst a patch of wildflowers. Again the startling snow plant makes its appearance as if to say it could only grow in unusual terrain. Beautiful young red firs grow beneath a tall remarkable red fir. The base of the tree is ringed by a mass of holom bark and forest duff. This pedest is it earthy brown is about a foot hole. The trail wanders on top as far as to ridge permits and descends as surely.

Under the shade of a red fir, if little grouse chicks are seen plump mother grouse, brown buff, is scurrying and whitring attract attention to herself, chicks, amid all this excitement, to cover. Farther on another mol grouse is seen protecting her you decoying and fluttering, she leher brood to safety in the d grass near the ferns.


The deep grass grows near bank of a little brook. So tiny is 🗉 brook that the grass is parted make sure of its course. A w marshy place lies beyond a swamp onions are found here. The are tiny spikes, miniatures of 11 domestic variety. The hooves many deer have worn a deep flat groove in the soft earth of the tra-The game trail ascends over scre rocks. In many places slides havnotched their impressions and spilled rock and gravel on the path Huge boulders of granite lie in the hed of sand and gravel, Rounded corners, smooth and textured tops, indicate that the original glacial action has been softened by the wind and water. An immense boulder, the shape of a hull of a capsized ship, seems to divide the trees from the flowers. A gravevard of trees lies beyond. Some have lost their crowns while others appear to have been blasted in the middle, lying in crisscross rows like a vast burial plot. Upon the trunk of a standing dead tree a beautiful, cream colored fungus is growing, nearly encircling onethird of the tree at a height of 2 feet. A tiny chipmunk scampers across a log: he seems alone and small in his kingdom of trees. Over a knoll of

the slope, An old torest burn provides a new stand of red fir. Tach is growing gracefully apart from the other. Not confined by close company they clothe themselves from their base to their top with groon, evenly-spaced branches.

Two young fawns dart out from boneath on overhanging shelf of rock. One bounds up into the brush and the other races away down the alope of polished rock. Both are as startled as the intruder. The fawns are lost from view as the trail passes botween two lacae boulders and descends a steep brush-covered bank. Lizards move hastily out of the way and a startled doe bounds out from cover and leaps in graceful arcs out of sight. It is a genuine struggle to keep track of the path and watch nature's children. Down the slope on a bit of flat land, moles are digging their mines. Long rows of hilled soil indicate the work of these miners. Across the meadow, walled in by

trees, the trail continues. The sun

shines brightly from the blue sky. False Solomon seal grows in a wet. boggy place near trees. Large green leaves, widely spaced on a husky stem, makes this a welcome sight. Butterflies and bees seek out the flowers and the birds sing in the nearby woods. The trail enters a corridor of trees, each with vellowgreen lichen on its bark and branches. Passing through the trees the trail winds along the tree-lined bank of a mountain stream. Peaceful now it glides along in a deep channel. It must have been a torrent in early spring. Entire trees, roots still intact in a clump of earth, have slid down the bank and all appear to be alive. Blue daisies border the trail in sunny spots, while ferns choose to grow in the shade. A tiny leopard lily, orange and yellow petals with a spotted center, grows in a place where the stream overflowed its bank. The trail approaches the opposite bank from which it began in the morning and it ends, as it began, by the stream



NOTES FROM MY TUOLUMNE JOURNAL

By Will Neely, Ranger-Naturalist


Conquer a peak? The "conquest" of Everest, they call it . . , as though one can conquer a peak by scrambling around on its top, as though that fly which alights on my table has conquered it! I remember the Chinese lable of the monkey who traveled for months across areat plains until he came to the place where he said the end of the earth dropped off into space and where five pillars supported the sky, when actually he had been running around the palm of Buddha's hand and found his five fingers. These little people who run upon mountains and call themselves mountaineers . . . have they, or have their gadgets, their ropes, pitons, expansion bolts and ice axes earned the credit?

I am alone on the mountain today, one of Tuolumne's most regal and majestic mountains, and I find myself wandering along the flanks and swelling base, and then am lead upward over the rocks, for I have heard of a rare succulent, a Claytonia growing in one of the seepy. rocky streams halfway up. But I gradually forget about Claytonia, for dark clouds have come up or materialized overhead and the great old mountain has become bigger and more somber, and its regal face now frowns in warning. I seem to be entering the great vaulted hall of Wotan, Above in the clouds old Thor is rumbling in his beard.

I climb on, possessed by a glorious, free wildness, going from rock to rock, over slates and rusty quartzites, over compressed, hard, no ing layers of old sea-bottom same whose extinct shores are now in ped by clouds, whose ancient tidpools are now cirques where glacie eddy and flow. The summit is but the smallest part of a mountain, 1 au there soon enough, but must go o again and down a ridge where the wind might be blowing with y more wildness, and I find it thersinging a mighty tune. It breathe of Pacific air, whose ocean vapor. are now icy crystals and sleety mists. How fine it is to be breathed upon by this sharp wind, I feel I and being etched.

I work across a narrow ridge and look down the precipice to the glacier and its moraines below, while in the lee side a flock of rosy finches gaily flies across the abyss, their songs ringing echoes from the walls, then like descending snowflakes, they alight on the glacier ice to feed,

When at last I start down to the meadows toward camp I wonder why it is necessary. Am I going back? Must we always go back to some place, to a camp or tent or house? Perhaps that is why the summit has such exaggerated importance because it represents the turning back place where one starts home. But why not let the top be the beginning? All places can be starting places, and where one is, is where one is going. A mountain climber nowadays is tied by a long elastic cord to his home base which sooner or later pulls him in again. But when one is truly free, one need



The View South From The Summit of Mi. Dana, Mi. Lyelland the Lyell Glacier to the Right of Center.

-Anderson

never leave the mountain, but can browse upon it, like a mountain sheep, up and sideways, always back, always home, always there . . . the mountain being food and home.

Below the alpine meadows begin, and I leave the rocks and follow the streams into the tufty alpine grasses. Water gurgles in little meanders in the sod, and I lie down in the soft grass to watch the drifting clouds as the storm moves off to the east. Turning over and examining the meadow at a trog's-eye view, 1 discover a patch of the rare snow willow (Salix nivalis), half an inch high. Few ever see it in Yosemite for there are just a few spots where it grows, and its tiny leaves poke up through the gravels and grasses and arctic sedges like little mouse-ears.

Among them is an even rare: plant, a little white flower which has migrated thousands of years ago from the arctic regions, perhaps from the Bering Straights. You will not find its name in any of the Yosemite flower lists, nor even in Jepson's *Flowering Plants of California*. It has crept in, unnoticed by most, found company with the snow willows and settled down to someday surprise collecting botanists. I will keep its incognito existence a secret.

The sun is long since down and I walk home through the forests in the dark, not at all wearied. But I am still home-bound and food-bound and have not yet learned to survive on a diet of rocks and wind as the lichens. Did I conquer Mt. Dana? Did It feel the little fly crawling on its top?

THE 1879 NATIONAL SUNDAY SCHOOL ASSEMBLY CONVENTION IN YOSEMITE VALLEY

By Richard L. Lehman, Ranger-Naturalist

For two years, the time since the last convention, church and Sunday school leaders from across the State and Nation had looked forward to the coming Sunday School Convention which was to take place in the famed Yosemite Valley. As the month of June 1879 neared, delegates to the convention converged towards Yosemite. From the East a special train chuffed westward across the continent. From Alaska and Japan missionaries and delegates were arriving in San Francisco. Travel from up and down the State quickened, and by the first days of June carriage and horse traffic choked the four wagon routes leading to Yosemite Valley. Delegates from 23 states and from nearly all of California's counties were arriving, mostly in their own conveyances.

Yosemite Valley bulged with people as it never had before, every sleeping place in hotel and home filled half-a-dozen to the room, and even the stable lofts and sheds found occupants. Tents dotted the valley floor and evening campfires, surrounded by groups of happy campers, brilliantly illuminated the Yosemite. The evening air rang with the mirth and song of the excursioning Sunday school leaders.

As the day for the opening of the convention neared, church leaders anxiously watched for the progress of the men who were erecting the chapel in which many of the assembly meetings were scheduled to be held. Work on the wooden structure had been under way since early in May near the base of the present Four Mile Trail. All during the proceeding year the Sunday School As sembly had conducted a national drive to secure funds to build the first church in Yosemite, and the occasion for the convention was the dedication of the non-denominational chapel.

At last, on the evening of the sev enth of June, Guardian Galen Clark opened the convention.* The new chapel, complete except for ceiling and paint, was filled to overflowing and many listened through the open doors and windows. After Rev. R. M. Gibson of San Francisco formally welcomed the delegates, they were treated to Chatauqua vesper services and an address by Rev. Dr. J. H. Vincent of Boston, in charge of the convention.

The next morning, the eighth of June, Sunday school was held for the first time in the Yosemite Chapel. With eight noted teachers headed by Dr. Vincent, and 116 pupils from 16 states, the first lesson, "The Restoration of the Israelites," was presented. The chapel was formerly dedicated at the morning service with Rev. Thomas Guard of Oakland preaching.

The attennion of the dedication Rev. Dr. Sheldon Jackson of Denver, who was head of Indian missions in Alaska Territory, talked on "The Aztecs". For the whole week that followed some kind of program was held in the chapel each day and evening. In addition to the religious services and programs led by a battery of eminent ministers and lecturers, including Rev. Dr. Joseph Cook and Bishop Matthew Simpson



Yosemite Chapel

-Aniel Adams

of Boston, the Rev. Peltz of New York, and Rev. Dr. Elle, the celebrated Hutchinson singers from Lynn, Mass., and a minstrel group from San Francisco performed. John Muir was present as he had been paid \$100 in advance to give two addresses on glaciation during the convention.

On the evening of June 12, Rev. Joseph Cook, an orator said to be the equal of Daniel Webster, spoke from the pulpit with great force, upholding the rending-of-the-earth's crust concept of the formation of Yosemite Valley. Muir spoke following Rev. Cook and, in mild tones, explained the evidence that the glaciers had left in Yosemite Valley which he had found in his explorations. The crowded audience was completely won over by Muir's mamner and quiet logic. The next morning 200 of the delegates, including Rev. Cook, followed the great naturalist to Glacier Point on what was perhaps the first interpretive excursion in the Yosemite.

During the course of the convention, the delegates had opportunity to turn sightseers and a good many explored the waterfalls, cliffs and the Mariposa Grove of Giant Sequoias. However, the disposition of at least one church leader was adversely affected by the rugged roads of the region. "At the 'trees' he evinced the most vituperate gualities of temper and mind in his abuse of the gentleman who acted a guide; and who ought to have given the clerical offender a sound thrashing ... and he was not the only one who murmured at every dollar that they had to expend . . , denouncing everyone connected with any business in Yosemite as liars, swindlers, and cheats."

On June 15 the convention adjourned to meet later in the month at Monterey, and after a few days the Mariposa Gazette reported "all the Sunday school marms and chapel orators have left the Valley." And although the hubub week of the convention was soon forgotten the Yosemite Chapel is still to be seen and is still in use—a memory of to the Sunday School Assembly and its convention here 76 years ago

REFERENCES

1. California Farmer, August 7, 1879, May 15, 1879, May 29, 1879.

2. Mariposa Gazette, May 31, 1879. June 14, 1879. June 21, 1879.

3. Son of the Wilderness, p. 202, Linnie Marsh Walfe, Alfred Knopf, 1951,

4. "Brief History of the Village Chapel," Rev. Alfred Glass, Yosemite Nature Notes 24 114 "Galen Clark gives his reaction to the construction of the chapel in the California Farmer, seems to be almost a sacrilege to build a church within the grandest of all God's temples. I it will clearly show the contrast between the frail and puny works of land, as combined we the mighty grandeur and magnificence of the works of God, and I hope it will do good."

THE CURIOUS COYOTE

By Ronald Bainbridge, Ranger-Naturalist

I am sure that many have expertenced the plaintive call of the mountain coyote. Perhaps its doleful nocturnal cry makes a back country visitor leel the need of putting another log or so on the campfire. Because of its color - a grizzled, greyish, tawny hue many mistakenly take the coyote for a gray wolf, of which there are probably none left in California. However, his appearance more resembles a German shepherd dog.

A never ending persecution of this fine rodent-dispenser has made him shy and coy whenever man is involved. In spite of bounties, traps, poisons and hunters, the coyote seems to be holding his own whereever wilderness still exists for he can rapidly adapt himself to everchanging conditions. The yapping covote who stays his distance at might, however. take night. change and furtively creep into your camp at dawn to look around. Why will they dare to invade the domain of their worst enemy?

One fine August morning at a coyote!

time when most people were just thinking of rising or, at the most, just getting their breakfast fire started was driving in the lower part of Yo semite Valley. Through the trees or one side of the road I spied a ma ture coyote nonchalontly trotting along in a path that was parallel to the progress of the car. I stopped only to see the coyote stop in his tracks, eyeing us all the time. I started up again and so did he. As I changed the speed of the car, his pace quickened. When I slowed, his trot also slackened. For well over a mile the co-companionship of coyote and car continued. Finally, apparently losing interest in the game. Canis latrans changed course and trotted into the woods.

I doubt that any love or trust exists on the part of the coyote as far as man is concerned. Apparently this incident indicates but one thing, like his foe *Homo sapiens*, the coyote is a curious being. I wonder if his long nose ever proves to be his downfall? Curiosity could kill the coyote!

YOSEMITE NATURE NOTES

PUBLICATIONS FOR SALE AT THE YOSEMITE MUSEUM

All mail orders should be addressed to, and remittances made payable to, YOSEMITE NATURAL MINTORY ASSOCIATION, YOSEMITE NATIONAL PARK, CALIFORNIA, Prices include postage, insurance, and an proper items, California State Sales Tax 3%, plus 1% County Tax.

BENERAL

Adams' Guide to Yosemite Valley, Illustrated \$1,6	55
Auto Tour at Yosemite Valley, Self-Guiding - Beatty and Harwell	10
Auto Tour of Yosemite National Park - Ditton and McHenry	ŝñ -
Climber's Guide to High Sierra (Sierra Club) 3	
Devils Postpile National Manument - Hartesveldt	
Devils Postpile National Monument - Hartesveldt	
Exploring Our National Parks and Monuments - Butcher (paper) 37	
Exploring Our National Parks and Monuments - Butcher (cloth)	40
Going Light - With Backpack or Burro - Sierra Club	20
National Parks, The - What They Mean to You and Me - Tilden (cloth) 5.4	ίñ-
National Parks, The - What They Mean to You and Me - Tilden (paper)	16
Park Ranger - Colby 1.4	45 -
Storr's Guide to John Muir Trail and High Sierra Region 2.2	20 -
Watertalis, Famous, of the World - Brockman	ίñ
Wildlife in Color - Peterson 4	
Yosemite Story, The - Scott	
Exacting and A the - South	6W -

ANIMAL LIFE

Animal Tracks, Field Guide to	4.10
Birds of Pacific States - Hoffman	5.35
	4.10
Birds of Yosemite - Stebbins	.85
Fishes of Yasemite National Park	.45
Mammals, Field Guide to - Burt and Crossenheider	4.10
Mammals of Yosemite National Park - Parker	.60
Reptiles and Amphibians of Yosemite National Park - Walker	.40
Survey of Sierro Nevada Bighorn - Jones	.60

TREES AND FLOWERS

Broadleaved Trees of Yasemite National Park - Brockman Cone-bearing Trees of Yasemite National Park - Cole	.60
Flowers of Coast and Sierra - Clements Sequaias, Yosemite, Guide to the - McFarland	4.80
Trees of Yosemite - Tresidder and Hoss	2.20
Wildflowers, Common, of Yosemite - Beatty, Harwell, and Cole Wildflowers, Western, Field Book of - Armstrong	5.35

HISTORY AND INDIANS

Gold, Guns and Ghost Towns - Chalfant Indians, Yosemite, Yesterday and Today - Godfrey	
Miwok Material Culture - Barrett and Gittard	2.25
Mother Lade Country, Guide to the - Brockman	.60
One Thousand Colifornia Place Names - Gudde	1.15
Steve Mather of the National Parks - Shankland	4.30
Wilderness World of John Muir, The - Teole	4.80
Yosemite's Pioneer Cabins - Uhte	4.00
Yasemite: The Story of An Idea - Huth	.30

GEOLOGY AND MAPS

Geologic History of Yosemite Valley (Professional Paper 160) - Matthes Geology of Yasemite Valley, Brief Story of - Beatty		20
High Sierra Camp Areas, Pocket Guide to (Clark) High Sierra Camp Areas, Trail Guide to (Clark) Incomporable Valley, The - Matthes (clath)		
Incomparable Valley, The - Matthes (paper) Map of Yosemite National Park, Tapographic Map of Yosemite Valley, Tapographic, shaded (geology story printed on back)		2.15
Map of Vesemite Valley, Tapoaraphic, unshaded (geology story printed on back)		30
North Country of Yosemite, Pocket Guide to (Clark) (poper) North Country of Yosemite, Trail Guide to (Clark) South Boundary Country, Pocket Guide to (Clark)		1.10
South Boundary Country, Trail Guide to (Clark) Rates for Yosemite Nature Notes (monthly periodical)	1 year	2.10
	2 years 3 years	

FOR CHILDREN

A Day With Tupi, An Indian Boy of th A Day With Tupi, An Indian Bay of th		1
Animal Friends of the Sierra (paper) Animal Frieds of the Sierra (buckram)	1.1	

SUBSCRIBERS ARE ENTITLED TO 10 ; DISCOUNT FROM ABOVE PRICES

Digitized by Yosemite Online Library

http://www.yosemite.ca.us/library/

Dan Anderson