
YOSEMITE

NATURE NOTES

VOLUME XXXVII - NUMBER 8

AUGUST 1958



-Josef Muench

Sunset over Sentinel Dome.





IN COOPERATION WITH THE NATIONAL PARK SERVICE.



-Rowe, NPS

Arthur E. Demaray

YOSEMITE Nature Notes

in its 37th year of public service. The monthly publication of Yosemite's park naturalists and the Yosemite Natural History Association.

John C. Preston, Superintendent Robert F. Upton, Assoc. Park Naturalist S. J. Zachwieja, Junior Park Naturalist D. H. Hubbard, Park Naturalist
R. F. Sharp, Asst. Park Naturalist
W. W. Dunmire, Park Naturalist Trainee

VOL. XXXVII

AUGUST 1918

NO. 8

ARTHUR E. DEMARAY

1887 - 1958

The death of Arthur Demaray on August 19 took from the National Park Family another of the stalwarts who fathered the Service. To me, he has always been a principal guide and mentor for Interpretation, Especially, is he credited with leading the park museum program out of the fungle of administrative entanglements which for a good many years obscured its identity and delayed its development. Probably those workers who in an earlier day were concerned with general park administration, finance, planning, development, protection, information, recreational resources and concessions are equally convinced that he led the way for them, also. That type of man was Arthur Demaray.

My earliest association with him was in Yosemite in 1926. In the temporary absence of Superintendent Washington B. Lewis, Mr. Demaray, then Administrative Officer in the Director's Office, served for a time as park superintendent. I have pleasant

recollections of the discerning interest shown by him in the very young park naturalist program and the always-constructive supervision which he exercised. Perhaps the insight into the public response which he gained during those months in Yosemite enlivened his concern with the potentials of Service-wide interpretive work. At any rate, through all the years the interpreters and researchers in the Director's Office and in the field found in him a neverfailing source of encouragement and guidance.

In the 1930s and early 1940s it was my good fortune to be rather closely associated with Mr. Demaray in Washington and to enjoy his generous personal friendship. He took me and my work "under his wing" in a very real sense, and I became well acquainted with his ability to carry problems of organization and staffing through the labyrinthine course set up by Budget, Civil Service, and Interior. The Museum Division came

into existence under his aegis, and he brought about administrative refinements in the broader set-up for Interpretation—refinements which facilitated the advance of all interpretive work and which today constitute a part of the foundations of the Naturalist-Historian unit of the service.

Arthur Demaray was a native Washingtonian. He was born there while his father, Edward A. Demaray, was secretary to a Minnesota sengtor. In 1903 when Arthur was 16 years old he took a job as messenger in the Geological Survey. During fourteen years of hard work, night school and individual study he made up for some of the formal schooling he had missed. He was still with the Geological Survey when he found a very charming helpmate, Alfrida Briggs, whom he married in 1913. In 1917 he transferred to the new-born bureau, the National Park Service, as a topographic draftsman. Successively he became editor, administrative assistant, executive officer, assistant director, associate director (for eighteen years), and director. He served on the National Capital Park and Planning Commission, the Zoning Commission of the District of Columbia, the Board of Trustees of the Welfare and Recreational Association, the National Arboretum Advisory Commission, the committee of officers of the Washington Monument Society and was the director of National Park Concessions, Inc. His numerous commendations and awards include the Cornelius Amory Pugsley Silver Medal, the decoration, Knight of Vasa, conferred by the King of Sweden, and the Distinguished Service Award of the Department of the Interior. In honoring him with the last-mentioned, on Nov. 8, 1951, Secretary Oscar L.

Chapman stated:

"Arthur E. Demaray . . . has had an outstanding part in developing the policies of the National Park Service. During many years he represented the Service effectively before the Bureau of the Budget and the Appropriations Committees of Congress. . . . He is praised for his effective encouragement of the program of historic sites-which sites now comprise a major part of the heritage of the Nation preserved in the National Park System. Mr. Demaray's keen judgment, fairmindedness, vision and unselfish devotion to his many tasks influenced countless actions taken by the National Park Service. He contributed helpful guidance to each new phase of its work. . . . Scores of employees have benefited from his counsel. He has displayed leadership, wisdom, and devotion to the public interest so distinguished as to earn the gratitude of the Nation and official recognition of the extraordinary quality of his service. . . . His is indeed a major contribution to the preserving of the National Park System and to the enlarging of its usefulness to the American people."

In the fall of 1951 Mr. Demaray retired after 48½ years of government service. He and Mrs. Demaray left their lovely Washington home in Rollingwood for a beautiful "Spanish estate" which they developed just outside of Tucson, Arizona. Their daughter, Elise Anderson, had preceded them in taking up residence in Tucson. For seven years Arthur enjoyed the stimulating life in the historic Spanish - American center and continued his work with National Parks Concessions, Inc. He took up


art work and produced a fine series of oil paintings, some of them featuring the local historic scene.

During 1957 and 1958 he suffered a great sickness. Death occured on August 19 at the Tucson Medical Center Hospital. Mr. Demaray's ashes were buried in Grand Canyon National Park on August 23. Mrs. Demaray and daughter, Elise, survive him.

I am sure that there is inscribed

upon the consciousness of each of Arthur's numerous friends a glowing record of his kindnesses and understanding. May there be a further lasting monument to him and his work! Reports from Washington indicate that study is being given to ways and means of commemorating the highly significant accomplishments attained by Arthur Demaray during his lifetime of service to National Parks.

-Carl Russell



-Anderson, NPS

Mr. Demaray and friends in the Mariposa Grove in 1950. From the left, Lawrence C. Merriam, Yasemite's Superintendent at that time: Mr. Demaray; the late Major O. A. Tomlinson, at that time Regional Director, Region 4; and Hillory A. Tolson, Assistant Director.

YOSEMITE

LITTLE NELLIE FALLS

By Shirley Sargent

Little Nellie Falls is one of the prettiest, least-publicized and most picturesque waterialls in the Yosemite region. Its very lack of prominence and out-of-the-way location, on the old Coulterville Road, endears it to those purposeful enough to know it. (The word "purposeful," to characterize admirers of the thirty-foot-drop falls, is correct. Very few travelers risk tires twice on the first nine miles of this dirt road. At many times of the year, "purposeful" may be considered synonymous with "foolhardy!")


Fed by Little Crane Creek, Little Nellie Falls splashes gracefully over granite in a shadowy canyon approximately midway between Big Meadow (Meyer's Ranch) and the Merced Grove of Big Trees. A jumble of fallen pines, alum root, azaleas, scarlet mimulus and shallow water cutting across the unbridged road add charm to the natural, unspoiled setting. The falls are situated just outside the western boundary of Yosemite National Park. There is a small, rude campsite just below the cascade in a fairly level area overlooking deep granite pools. Cold water only!

The famous and redoubtable Coulterville Road won the dramatic race to be the first stagecoach route into Yosemite Valley on June 17th, 1874, a dusty month ahead of its hated rival, the Big Oak Flat Road. Dr. John T. McLean, who built the winning road, had a high-spirited, popular daughter named Mary Ellen, who was known as "Nellie." Spying the joyous, wilderness fall on a survey trip in the early 1870's, McLean promptly called it after her. Later the site was used for a construction camp by McLean and his men. Nellie camped there often, both during and after the building of the road.

Now that Yosemite is reached by modern mountain highways — sans dust, rocks and ruts — the first part of the Coulterville Road is seldom seen by the casual tourist or known even to eager fishermen. A visit to this enchanting, peaceful place is well-worth the twelve mile round trip from the junction of the road with the All-Year Highway, just below Cascade Falls.

However, the Coulterville Road is not "another new freeway for your safety." Best — dustiest too — months to travel it are July and August. Inquiries should ALWAYS be made at Park Headquarters in Yosemite as to the condition of the road between Big Meadow and the fall itself. Many unwary souls have been stuck on this often-rutty stretch.

As Chief Itchyfoot, sage of the Sierras, says, "The road to Little Nellie is paved with good shovels!" YOSEMITE 108



Little Nellie Falls.

-Shirley Sargent

YOSEMITE WEATHER PICTURE FOR 1957-1958

By Jack Fry, Ranger-Naturalist

In 1957, well over one half of the visitors to Yosemite National Park came in June, July and August. Although many of these travelers return to the park during the winter months, many of them see the park only during the summer time. In order to answer some of the questions asked by the latter group of visitors regarding what Yosemite National Park is like during the winter months, the following information has been abstracted from the monthly reports of the Chief Park Ranger.

The data on temperatures are for Yosemite Valley only. The highest temperature recorded in the Valley was 97° in September, although the highest maximum average was 88.4°, recorded in July. The lowest temperature was 20°, recorded in January, and the lowest minimum average, 28°, was also recorded during the month of January.

Official winter temperatures are recorded at South Entrance, Yosemite Valley, and Badger Pass. The lowest temperature officially recorded in the park last year was at Badger Pass - 1° on March 9, and the highest was 97°, recorded in Yosemite Valley during September. A minimum temperature thermometer, i.e., one which records increasingly lower temperatures until it is reset (much the same as a clini-

cal thermometer will record increasingly higher temperatures until it is reset) recorded 22° below zero at Tioga Pass Entrance Station last winter. However, no one is stationed at Tioga Pass during the winter so the thermometer was set by the last man to leave in the fall and read when the station was opened in the spring, thus, the date of this low reading is not known and it is, therefore, not official.

The first rain of the year (July 1957-June 1958) was on September 17 when .09 inches were recorded. The wettest month was March during which 10.21 inches of rain were recorded. February was next with 9.75 inches. During the entire year a total of 45.14 inches of precipitation was recorded, 10.14 inches greater than the normal rainfall (35 inches).


During the past year the snowpack was one of the heaviest during the time records have been kept since 1930. The first snows of the year were recorded on the Tioga, Mariposa Grove and Glacier Point roads on the 20th and 21st of October. During November, 14 inches were recorded at Badger Pass, Yosemits's ski center. This had melted to 4 inches by the end of the month On the 14th of November, the Tioga and Big Oak Flat roads were officially closed for the season. The first snow in Yosemite Valley was on



CODMITE 110



Although the Snow-Cat has made traveling easier, skis are carried, just in casel -Anderson, NPS



111 DOMENTE



-McIntyre, NPS

A hollow aluminum rod, pushed through the snow to the earth below, is weighed to determine water content of the snow brought up in it. Park Rangers Ken Ashley and Fred Martischang at work.

November 5th when "traces" of snow were recorded. Traces were also recorded on the 16th of that month.

On December 18, 4 inches of snow fell in Yosemite Valley, thus insuring residents and visitors of a white Christmas. Snow records for Badger Pass show 3 inches on December 1, 23 inches on the 22nd, and 18 inches on the 31st.

In January there were 4 inches of snow in Yosemite Valley, and by the 26th the depth of the snowpack at Badger Pass had increased to 51 inches. February also found 4 inches in the Valley and an increase to 81.5 inches at Badger Pass.

In March the results of the annual snow survey gave the following picture:

Snow Course		Depth ('57-'58)	
Ostrander Lake	8,600	127.7	87.5
Gin Flat	7,150	166.3	80.7
Snow Flat	8,700	146.9	100.7
Tuolumne Mead.	8,555	83.0	57.9

On April 6 the snowpack at Badger Pass increased in depth from 140 inches to 172 inches, but it had lowered to 102 inches by the end of April, During the month of May snow conditions were such that three park roads were officially opened. The Big Oak Flat road was opened on the 17th, the entire Mariposa Grove road on the 19th, and the entire Glacier Point road on the 30th. It was not until the 22nd of June that the Tioga Road could be officially opened. At that time most of the high country above Merced Lake and Tuolumne Meadows was still under from 3 to 4 feet of snow.


A RARE FERN IN YOSEMITE

By Robert J. Rodin

Recently on a field trip in the Vicinity of Arch Rock the author name upon a fern not previously reported from Yosemite, and usually found at lower foothil elevations. Pityrogramma triangularis variety pallida cometimes placed in the genus Gymnogramme) is a rare fern. It is a variety of the common gold fern. Pityrogramma triangularis, so named occuse of an exudation of golden waxy material on the under side of the fronds before the black spores form. The rare variety pallida gets its variety name because of its color also; a pallid or white wax covers the upper and lower surfaces of the trond and also the stalk. Since it

has been given no common name in the literature this author will refer to it as the White Fern.

In shape and size it appears nearly identical to the gold fern, as can be noted in the accompanying illustration, but this variety is noticeably lighter green and a more delicate fern. It grows only in very protected places, and the new location is in cave-like shade beneath great granite boulders where it remains cool even on a very hot day. When summer dryness finally cause the ferns to die back, the whitish powder still remains on the dry stems and curled leaves.



The White Fern, Pityrogramma triangularis vasiety pailida, found growing near Arch Rock Ranger Station in protected shady places.

Lower photograph shows lower sides of two varieties, left the White Fern, variety pailida, and right the Gold Fern, Pityrogramma triangularis.

-Rodin





-Anderson, NPS

The Grizzly Giant in the Mariposa Grove has a dead top.

SEQUOIA TOPS

By Glenn B. Coy, Ranger-Naturalist

One of the questions frequently asked ranger naturalists in the sequoia groves is, "Ranger, if the top of the tree had not been knocked out by lightning, how tall would it be?" The fact is that with but a few exceptions the sequoias would not be very much taller than they are at present.

There are many limiting factors the height of any forest tree. A tree of the size of the sequoia presents pecial difficulties. One of the mystories of plant physiology is the mannor in which the uplift of water and minerals to such an altitude can be accomplished. Suggestions such as osmosis and capillarity leave many important questions unanswered.

Most of our western conifers tend to form a pointed top when young. If this top is destroyed, a branch in the topmost whorl usually bends upward to take its place. This pointer will persist as long as the tree has by youthful vigor and is growing rapidly. As maturity approaches, the top loses its point and a rounded or dome shape begins to appear. This is the time when the tree is orized by lumbermen for cutting. following this period they become more and more subject to plant disease and insect attack. Old age characterized by the barren, or mag, tops and many dead and dying branches. The ages for each Mage depend upon the species of tree and environmental factors.

The giant sequoias are not bothered by many of the old age problems which beset other trees. They do, however, go through the



-Anderson, NPS


Closeup of top of Grizzly Giant.

same growth stages. There are few trees which have the same sharp pointed, feathery symmetry of the young trees. As they reach advanced years, they have little that distinguishes them from other forest trees. It is only in maturity that they take on those characteristics of exceptional diameter and height which make them wonders of the world.

Although we know of no natural reason, with the exception of fire, for the death of the standing seauoias, there are several reasons for dead tops. The one most frequently

mentioned is lightning. This might be given more credence if some of the affected trees were not in protected locations. A more credible cause is the gradual dying away of the top due to root damage or lack of water. One cause of this condition could be the gradual drying of the whole southern Sierra which makes the supplying of water to such a great height very difficult. Trees have been observed to die back progressively from the tops after suffering continued fire damage to their trunks. Factors such as road building, with the cutting of roots, and human erosion undoubtedly play an important role with some trees, also.

The sequoias, in all probability, reach their maximum height at between 1500 and 2000 years. After this age they might be said to be mature trees. Those which are 3000 to 3800 years may be in late maturity or old age. Of this last we cannot speak definitely, though, since with their relative security from insect attack and plant disease there seems to be no reason except fire for their death. Any tree will increase in girth as long as it lives so our big trees cannot be said to continue the taper of a thirty foot tree on up to a point. Rather they have long ago reached a maximum height and like many a mature human have been increasing in girth ever since.



—Anderson, NPS
The top of the American Legion tree is also dead.



PUBLICATIONS FOR SALE AT THE YOSEMITE MUSEUM
All mail orders should be addressed to, and remittances made payable to, YOSEMITE NATURAL
HISTORY ASSOCIATION, YOSEMITE NATIONAL PARK, CALIFORNIA, Prices include postage, insurance, and on praper items, California State Sales Tax 3%, plus 1% County Tax.

GENERAL

Adams' Guide to Yosemite Valley, Illustrated Auto Tour of Yosemite Valley, Self-Guiding - Beatty and Harwell Auto Tour of Yosemite National Park - Ditton and McHenry Campsite Finder (Western) - Hartesveldt Climbers Guide to High Sierra Sierra Club Devils Postpile National Monument - Hartesveldt Exploring Our National Parks and Monuments - Butcher (paper) Exploring Our National Parks and Monuments - Butcher (clath) Going Light - With Backpack or Burro - Sierra Club Happy Isles Nature Center, Your Guide to - Hubbard National Park Story in Pictures - Story	\$1.65
Auto Tour of Yosemite National Park - Ditton and McHenry	
Campsite Finder (Western) - Hartesveldt	1.65
Devils Postpile National Monument - Hortesveldt	3.25
Exploring Our National Parks and Monuments - Butcher (paper)	3.75
Exploring Our National Parks and Monuments - Butcher (clath)	5.40
Happy Isles Nature Center, Your Guide to - Hubbard	20
National Park Story in Pictures - Story	
National Parks, The - What They Mean to You and Me - Tilden (cloth)	6.20
Nature Trail - Inspiration Point Self-Guiding - Carpenter	.20
Noture Trail - Mariposa Grove Self Guiding - Wasan	20
Place Names of Yosemite Valley - Hartesveldt	4.25
Rocks & Minerals, How to Know Them - Pearl	
This is California - Obert	2.25
Waterfalls, Famous, of the World - Brockman	
Yosemite and the Sierra Nevada - Ansel Adams & John Muir	12.70
Happy Isles Nature Center, Your Guide to - Hubbard National Park Story in Pictures - Story National Parks, The - What They Mean to You and Me - Tilden (cloth) National Parks, The - What They Mean to You and Me - Tilden (paper) Nature Trail - Inspiration Point Self-Guiding - Carpenter Nature Trail - Mariposa Grove Self Guiding - Wason Outdoor Hazards - Real and Fancied - Hood Place Names of Yosemite Valley - Hartesveldt Rocks & Minerals, How to Know Them - Pearl Starr's Guide to John Muir Trail and High Sierra Region This is California - Obert Waterfalls, Famous, of the World - Brockman Yosemite and the Sierra Nevada - Ansel Adams & John Muir Yosemite Story, The - Scott Yosemite Trails & Toles - Taylor	.90
ANIMAL LIFE	
Animal Tracks, Field Guide to - Murie	4.30
Birds of Pacific States - Hoffman	5.40
Birds of Yosemite - Stebbins	.85
Fishes of Yosemite National Park - Evans-Wallis	50
Mammals of Yosemite National Park - Parker	4.30
Reptiles and Amphibians of Yosemite National Park - Walker	.45
Animal Tracks, Field Guide to - Murie Birds of Pacific States - Hoffman Birds, Western, Field Guide to - Peterson Birds of Yosemite - Stebbins Fishes of Yosemite National Park - Evans-Wallis Mammals, Field Guide to - Burt and Grossenheider Mammals of Yosemite National Park - Parker Reptiles and Amphibians of Yosemite National Park - Walker Survey of Sierra Nevada Bighorn - Jones	
TREES AND FLOWERS	
Cone-begring Trees of Yosemite National Park - Brockman	
Ferns, Field Guide to - Cobb	4.30
Sequolas, Yasemite, Guide to the - McFarland	.50
Wildflowers of the Sierra (80 color photos) - Hubbard	
Broadleaved Trees of Yosemite National Park - Brockman Cone-bearing Trees of Yosemite National Park - Cole Ferns, Field Guide to - Cabb Sequolas, Yosemite, Guide to the - McFarland Wildflowers, Common, of Yosemite - Beatry, Harwell and Cole Wildflowers of the Sierra (80 color phatos) - Hubbard Wildflowers, Western, Field Book of - Armstrong	5.40
Ghost Mines of Yosemite - Hubbard (paper) Ghost Mines of Yosemite - Hubbard (cloth) Gold, Guns and Ghost Towns - Chalfant Indians, Yosemite, Yesterday and Today - Godfrey John Muir, Protector of the Wilds - Haines-Marrill Miwok Material Culture - Barrett and Gifford (paper) Mimok Moterial Culture - Barrett and Gifford (cloth) Mother Lode Cauntry, Guide to the - Brockman 100 Years in Yosemite - Russell (paper) 100 Years in Yosemite - Russell (cloth) One Thousand California Place Names - Guide Steve Mather of the National Parks - Shankland Wilderness World of John Muir, The - Teale Yosemite: The Stary of An Idea - Huth	
Ghost Mines of Yosemite - Hubbard (paper)	1.20
Gold, Guns and Ghost Towns - Chalfont	3.80
Indians, Yosemite, Yesterday and Today - Godfrey	
Miwok Material Culture - Barrett and Gifford (pages)	2.00
Mimok Material Culture - Barrett and Gifford (cloth)	3.25
Mother Lode Country, Guide to the - Brockman	.60
100 Years in Yasemite - Russell (cloth)	3.25
One Thousand California Place Names - Gudde	1.15
Steve Mather of the National Parks - Shankland Wilderness World of John Muir The Tools	6.20
Yosemite: The Stary of An Idea - Huth	.35
BEDEUGT AND MAPS	
Geologic History of Yosemite Valley (Prof. Poper 160) - Matthes Geology of Yosemite Valley, Brief Story of - Beatty High Sierra Camp Areas, Pocket Guide to - Clark High Sierra Camp Areas, Trail Guide to - Clark Incomparable Valley, The - Matthes (paper) Map of Sequeia-Kings Canyon NP, Topographic - USGS Map of Yosemite National Park, Topographic - USGS Map of Yosemite Valley, Topographic, shaded (geology story printed on back) North Country of Yosemite, Pocket Guide to - Clark	5.75
High Sierra Camp Areas, Pocket Guide to - Clark	60
High Sierra Camp Areas, Trail Guide to - Clark	1.15
Map of Segupia-Kines Carvon NP Topographic - USGS	2.15
Map of Yosemite National Park, Topographic - USGS	.60
Map of Yasemite Valley, Topographic, shaded (geology story printed on back)	.60
North Country of Yasemite, Trail Guide to - Clark	1.15
North Country of Yasemite, Pocket Guide to - Clark North Country of Yasemite, Pocket Guide to - Clark South Boundary Country, Pocket Guide to - Clark South Boundary Country, Trail Guide to - Clark South Boundary Country, Trail Guide to - Clark	
	1.15
A Down with Tuni An Indian Bound the Steel St.	
A Day with Tupi, An Indian Boy of the Sierra - Hubbard (paper) A Day with Tupi, An Indian Boy of the Sierra - Hubbard (cloth) Animal Friends of the Sierra - Hubbard (paper) Animal Friends of the Sierra - Hubbard (cloth)	1.20
Animal Friends of the Sierra - Hubbard (paper)	1.20
Animal Friends of the Sierra - Hubbard (cloth)	3.00

