RECEIVED

MAY 19 1960

STATE COLLEGE LIBRARY

ME XXXIX MBER 3 CH 1960





IN COOPERATION WITH THE NATIONAL PARE SERVICE.

NATURE NOTES

O s e m i t e Since 1922, the monthly publication of the National Park Service and the Yosemite Natural History Association in Yosemite National Park.

John C. Preston, Park Superintendent

Douglass H. Hubbard, Park Naturalist

Robert F. Upton, Associate Park Naturalist

Paul F. McCrary, Assistant Park Naturalist

Herbert D. Cornell, Junior Park Naturalist

Keith A. Trexier, Park Naturalist Trainee

OLUME XXXIX

MARCH 1960

NUMBER 3

THE PACIFIC DOGWOOD

Robert W. Crippin, Ranger-Naturalist

One of the most beautiful of Yomite's deciduous trees is the Patc dogwood. In spring its delicate, ridely opened blossoms make it ery picturesque. During the heat of ummer its bright green leaves conast sharply with the dark shades the conifers. In fall these same aves turn a brilliant red, changing o underforest into a spectacle of olor. Finally, in the dead of winter, agging branches, devoid of foliage, apport interesting patterns of snow md ice.

A moisture-loving plant, dogwood usually found along streams or in hady forests where soil evaporation very slow. Here it is most often sociated with Douglas-fir or giant quoia. Although occasionally aund as high as 7000 feet, its most eneral location is at lower elevaons of 4000-5000 feet. On the valley oor dogwood may be seen near

Happy Isles, all along the Merced River and in the vicinity of Fern Springs and Mirror Lake. Outside the valley it is prominent at Mariposa Grove and along the Wawona and Big Oak Flat roads.

In Yosemite National Park dogwoods reach heights of from twenty to thirty feet and are from ten to twenty inches in diameter. The trunk is generally straight and is characterized by a smooth, thin, dull gray bark. Crowns are narrow and composed of short branches. Leaves are opposite with prominent pinate veins running out to the margins in a graceful curve.

Flowers of the Pacific dogwood are unusual! The big, white "petals" are in reality bracts. True dogwood flowers are actually crowded into a dense button in the center of these petal-like structures.

Small clusters of shiny red berries



The spring dogwood display brings mony people on special trips into Yosemite National Park.

-McIntyre, NPS

contain seeds and are the fruit of the dogwood. These berries are readily eaten by birds and small mammals.

Dogwood belongs to the plant genus Cornus, a name which was derived from the Latin word for "horn", referring to the very tough, hard, hornlike wood.

David Douglas, the first botanist to observe this tree, saw it in the Columbia River Basin in 1825. He mentioned the use of its tough wood by the Canadian explorers for masts and spars for their canoes. However he made an error in describing it as a variety of the eastern flowering dogwood.

First to recognize this shrub as a new species was the botanist Thomas Nuttall. James Audubon gave it the name Cornus nuttalli, in honor of his friend.

Audubon had started a series of

American bird portraits. When he began work on the band-tailed pigeon plate, he wanted a typical western tree. In the selection of such a plant he sought help from Nuttail who had collected extensively in the far west. Nuttail sent him specimen of the then undescribed Pacific downood. At the suggestion of Nuttail Audubon described and named the tree. It was the only plant to be described by James Audubon.

cribed by James Audubon.

The exact origin of the name dog wood is debatable. One version is that the twigs of a European species were used widely in the making meat skewers (miniature daggers) hold pot-roasts together. For that reson the plant came to be called the daggerwood, a name which proably soon became shortened to dog wood. Another theory is that the name originated from the old English practice of steeping the bark

make a solution for washing mangy dogs.

Dogwood bark has been used successfully in place of quinine an antimalarial drug and pow-

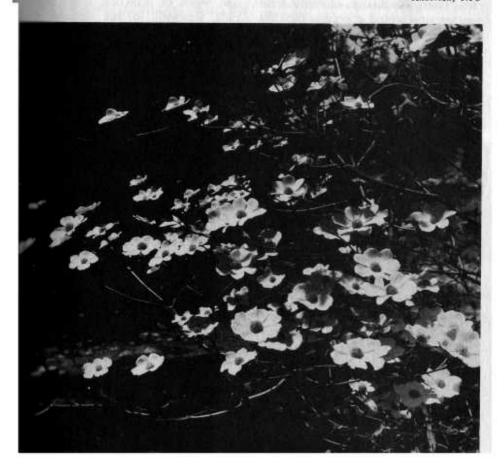
tooth powder. In some species, bark from roots gives a vivid scarlet dye. The wood was used by early settlers in the making of such tools as mallets and hammers.

The true flowers, possessing only stamens and pistils, are clustered in the center "button".

Cream white scales or bracts surround the "button" and are sometimes improperly regarded

petals."

-Anderson, NPS



THE ORIGINAL HELICOPTER

Charles B. Vollmer, Ranger-Naturalist

Man has emulated nature's "firsts" in many of his inventions. Early last summer I had the opportunity to be the subject of Goshawk divebombing tactics. With the discovery of the western world, and eventually its bird life, men who dreamed about the possibility of flight must have looked longingly at the hummingbird. From the design of early helicopters, one would conclude that the inventors were attempting an imitation of these birds. Old motion pictures show one version with flapping wings, another with an oscillating circular wing.

Perhaps no other avaian friend amazes us more than this minute expert of aerial versatility. The diving pursuit on bees who invade their territory is well known. One observer has heard the impact of the hummingbird's beak against or into the bee.

The appearance of the rufous hummingbird in the vicinity of Happy Isles in Yosemite National Park during the period of July 15 to August 15, is not unusual. But the arrival of so large a number, and their concentration in this moist area last summer aroused my interest and curiosity. So profuse was the wooly mint here that the migrating hoards had sufficient food.

Humming birds are unique to the Western hemisphere, with the vast majority of the five-hundred species inhabiting the tropics.\(^1\) Of the eighteen or so species that come into the United States, only the ruby throated hummingbird is found east of the Rocky mountains. The western states are blessed with the remainder.

The rulous humminghird breeds on the Pacific slopes of North Amer ica from about latitude 44° (Oregon) to Lat. 61° (in Alaska), during the months of March and April.2 Late migrants may be seen in California in May or even June.3 Then in the last week of Tune the male parent bids farewell to his spouse and young: for the call of migration is strong and cannot be denied. Two of three weeks later the females and their young set off for their winter home in southern Mexico.4 Yosemite valley provides a pleasant and nu tritous stop-over for a period of nearly a month.

During this month I had the opportunity to observe these visitors a various time of day. Whenever arrived many were at work on the blossom of the wooly mint. The antics of these wee birds amaze the lay man and the ornithologist alike. The exact aerodynamics of their maneu vering and hovering flight is no known to me. They are said to achieve flight in excess of sixty miles per hour. Flight in any direction and hovering is made possible by wing beat of seventy per second.

Identification of females in the field is next to impossible. In the male the back and head is bronzy green blending to rufous on rump and tai coverts. The throat is lightly speckled with brown on gray. A white partia collar extends centrally into the breast, giving way to a rufous breas and tail coverts. Tail feathers blend

where on the ends, with white on outer edges. Young males appear have more rufous above and esially more rufous on the rump. The garget is small, but definitely a stallic red.

What confused me for a while was apparent mating maneuvers of males. Mr. W. J. Fitzpatrick, an authologist with many years in Youtto Valley, kindly came to my with the suggestion that this was pseudo-mating procedure of the ung males. Their rapid diving males wings in wider and wider about a female. Vertical flights the females, go as high as the talbouglas-fir. Each resembled the

adult male's courting, which these youngsters had never observed. These flights were repeated again and again while I sat for hours observing them.

What was this premature mating behavior? Could it be a mother's instruction in the fine art of courting? Or was it an early expression of an urge, that needed no learning in these young males of two or three months?

Ibid.
 Ibid.

6. Ibid.

the beginning of the interpretive program in Yosemite National Park in 1920, bird

-Anderson, NPS




Robert S. Lemmon, Our America Birds; Doubleday & Co., Inc. Garden City, New York, 1952, pp. 15-16.

pp. 15-16.

William Leon Dawson, The Birds of California:
South Moulton Co., San Francisco, California,
1923. Page 930.

^{5.} Robert S. Lemmon, Our Amusing Birds, etc.



The stagecoach ride over the Big Oak Flat Road was an exhilarating experience for many earlyday visitors to Yasemite Valley.

I think we all agree that a national park is not merely scenery. A national park embodies something that cannot be found everywhere - it embodies bistory, a way of life, primitive experience, early environment. It has the elements capable of providing that lifting of the spirit for which modern civilization is willing to pay so much. A national park is specifically dedicated to these intangible and imponderable qualities. Above all, national features in a national park should have validity.

-Boysen

ADDITIONS TO THE VERTEBRATE FAUNA OF YOSEMITE

John D. Cunningham, Ranger-Naturalist


Since publication of Walker's Reptiles and Amphibians of Yosemite Nature Notes, 25(1): 1-48) and Parker's Mammals of Yosemite National Park (Yosemite Nature Notes, 31(6):52-105), three vertebrates new to the fauna of Yosemite have been discovered.

On July 9, 1949, several slender salamanders (Batrachose bs attenuatus) were collected or observed in a very damp, rotten log near the Henness Ridge Fire Lookout, close to the park boundary in the southwest part of Yosemite, On August 3, 1958, a search was made of Henness Ridge but no salamanders were discovered. The area surrounding the lookout is dry and exposed with decomposed granite soil and scattered boulders. The few logs present were overturned and were slightly damp beneath, presumably from thunderstorms the previous week. Vegetation is dry Transition, dominated by yellow pine (Pinus bonderosa), incense codar (Libocedrus decurrens), black oak (Quercus kelloggi), manzanita (Arctostaphylos sp.), and mountain lilan (Ceanothus sp.). Moisture conditions exist on the northern slopes and sugar pine (Pinus lambertiana) and white fir (Abies concolor) are to be found there. The entire area seems somewhat atypical for the species but, as is the case in the mountains of southern California, these salamanders aestivate when conditions

become intolerable. The small size of the slender salamander, and its relatively large surface area, make it susceptible to desiccation. Probably the best time to further search for *Batrachoseps* would be in the spring or early summer.

During the summer of 1955, bullfrogs (Rana catesbiana) were discovered in a pond near the Ahwahnee Hotel in Yosemite Valley. The bullfrog is a native of the eastern United States but has been introduced into many sections of the West. It seems to have become well established wherever introduced and, because of its large size, voracious appetite, and proclivity toward feeding upon amphibians, must be considered a major factor limiting the distribution of other anurans. If the bullfrog becomes established in Yosemite, the native populations of the Pacific treefrog (Hyla regilla) and the Western toad (Bufo boreas) can be expected to diminish.

Two long-eared, or lump-nosed, bats (Corynorbinus rafinesquei) were captured in Yosemite Valley, 4.2 miles west of Yosemite Village, on September 6, 1957. Ingles in his Mammals of California and Its Coasta Waters lists the species as occurring in the Sonoran Life Zones. The above locality is well into the Transition Life Zone. Fifteen species of bats are now found within the boundaries of Yosemite National Park.



THE OTHER HALF OF HALF DOME

William E. Steinkraus, Ranger-Naturalist

A day's exhibit of grandeur is climaxed in scenic Yosemite Valley by the last rays of golden sunlight creeping up the sheer face of Half Dome, the granite guardian perched high on a jagged pedestal.

How many centuries ago did the weeping indian profile, sketched on the great granite face, first see the light of day? Where is the other half of Half Dome? — I can almost hear the echo from a million valley visitors.

Yosemite valley, superabounding in superlative scenery, is crowned by the most colossal dome of the Sierra Nevada. Half Dome, reaching to an elevation of 8852 feet, rises 4850 feet above the valley floor. An

observation from above reveals a long, 500 by 1500 yard, oval-shaped monolithic structure with a very steep southeast side. The opposite side, trending north 45° east, is a sheer face rising at an 82° angle 2000 feet above its base. The top constitutes a 13 acre gentle rolling summit.

It is carved from the most massive type of granite in the Yosemite region. Half Dome quartz monzonite is identified as a medium-grained light-gray rock. The dark minerals, biotite and hornblende, are well-developed crystals inside the quartz and feldspar. Biotite crystals form thin hexaginal plates 1/8 to 1/4 inch in diameter. The hormblende prisms

range from 1/8 to nearly 1 inch in length.

The story of Half Dome begins with a large granite intrusion. Hot molten material within the earth pushed the overlying metamorphic rock upward into a domed structure. If hot magma hardens after it stops moving, the rock will be massive, but if the upward push continues while the rock is crystallizing, structural features will result. The intrusive mass bordering the overlying layers of the metamorphic crust cooled first. Liquid rock beneath continued to rise, building up stresses in the newly frozen local granite. The hardened rock failed by breaking up into concentric shells while the downward cooling and upward movement continued. The resulting dome structure may be compared to the concentric arrangement of an onion.

While an intrusive mass is cooling, the rock contracts. Vertical, tension fractures may result separating the mass as evidenced by the face of Half Dome.

During the Sierra Nevada uplifts, a modified V-shaped Tenaya canyon was sculptured out of the granite rock beside Half Dome whose front runs parallel to the deply incised canyon.

Doubtless, the massive dome existed as a high rounded ridge before the beginning of the ice ages a million years ago. Its face had not yet been exposed.

The early El Portal glaciers covered the valley with moving ice passing 700 feet over Glacier Point. Tenaya glacier, a tongue of ice entering Yoemite valley from the northeast, reached to within 500 feet of the top of Half Dome. It plucked away the fractured granite of Tenaya canyon, gouging out a steep-sided U-shaped valley.

Half Dome's other side was not a mirror image of the existing half. If the dome had been symmetrical in its massive structure, the glacier could not have carved a sheer northwest face. The glacier failed to pluck away the opposite side of the dome when the ice encircled it. A single shell covers the long southeast side. Its massive character is manifested by its long period of exposure; since the last shell broke away, gullies, nine inches deep running down the steep slope, have been cut into the granite.

The shells will peel off according to the joint pattern produced when the granite cooled. Disintegration is effected mainly by frost sapping and plucking. Outer shells are only one to two feet thick at the summit. They become increatingly thicker toward the massive center.

Half Dome's missing section, comprising a more fractured mass, was plucked away and carried downstream by the moving ice. A zone of northeast trending joints exist in the surrounding rock parallel to the face of the dome. At the northeast end of the face, a remnant of Hall Dome's other side has been left behind. Vertical sheets, parallel to the face, once terminated in this granite shoulder. Jointed sheets were easily guarried by the glacier. The section of rock, towering above the ice, would be undercut and then, break ing away, would drop down upon the advancing glacier. The disintegrated granite was carried through Yosemite valley. Some of the debrin must lie at the bottom of the valley buried beneath the fill deposited during the last glacial cycle. The Wisconsin glacier never ascended to the base of Half Dome.

A great quantity of Half Dome quartz monzonite, deposited by the early glaciers, is found between bridalveil Falls and El Portal. Of course only a smal proportion of this granite deposit originated in the familiar dome. But here lies part of the other half" of Half Dome.

Another remnant, a section of the "other half", is still attached to the massive structure. A precipitous overhang, extending 90 feet out from the face, clings tenaciously to the main body. A deep vertical crack, 10 inches wide, coinciding with the edge of the great face, separates the two parts at the summi along their northeast contact zone.

Half Dome's "other half" comprises many different shapes and sizes between its overhanging mass and the canyon bottom at El Portal.

YOSEMITE FALLS IN THE MOONLIGHT

Ted R. McVey, Ranger-Naturalist

The stream near flood stage, filling both channels.

folid white water crashing over the rocks in its mad dash to the Valley floor.

Then a wonderous sight.

The soft beams from the moon, and the mist from the falls had created an enchanting lunar rainbow;

A shimmering arch of soft eerie silver light curved across the base of the falls.

It danced before me teasingly, now appearing brightly and then fading away as the clouds blotted out the light from the moon above.

NOTES FROM MY IOURNAL

William L. Neely, Ranger-Naturalist

I write of a certain rebellious spirit in Nature. The sentimental often speak of the calm and peace of the mountains and the never-changing tranquillity of life up here, "away from our rapidly-changing civilization."

They are lulled.

If you are alert you will find that Nature is always redoing her hair and shifting the furniture around. She is never satisfied with the course of a stream through the meadows and is forever washing down the granites with floods and freshets, and ringing up a howling good thunderstorm when things get too dull.

I admire the coyote. Unlike introspective man, he never analyzes his actions or worries about his conflicts with the world, nor nurses regrets for yesterday's mistakes. He is forever in the present. One finds this healthy attitude all through nature. When the hawk is near, the birds set up an agitated racket. He swoops down and carries off a sparrow. When he is gone there is some fluttering about, but soon from some tree a song is heard again and business resumes.

The coyote faces the day . . . he never yearns for the "good old days." I think the great ones are not those who bring about great changes, but those who can meet and adjust to the change that has been made. The coyote's survival, like that of the crow and those exasperating aphids,

testifies to an ability to meet change, survive and thrive.

I am not so impressed by the unchanging calm of nature that one reads about all the time, but rather by the constant mutability of nature, and for the elasticity with which wild things face the extremes. Last year it was cold and wet; this year parched and dry. We all talk about it, but the coyote goes about his business. If the streams dry up, all the more stranded fish to fatten him.

And yet the plants and animals are not always responsible mirrors to reflect daily events or normal climates. The knobcone pine is a reflection of a fire-climax. It waits patiently to seed itself, bearing constituted an only be opened in the hoo of a fire. That fire may be rare or never come, but it has made the adaptation to an extreme and not the normal. Yet, on the other hand, the trout in this dry summer will die by the thousands in dried-up streams.

Even the destructive needlemine that's raging through the Tuolumn forest... in its dependence upon the lodgepole pine will it completely destroy its host, and in so doing destroits own self? We ask these question. The coyote doesn't. I see him in the meadow. He is scratching his and looking down a ground-squire hole. I envy his complete immersion his environment.

PUBLICATIONS FOR SALE AT THE YOSEMITE MUSEUM

All mail orders should be addressed to, and remittances made payable to, YOSEMITE NATURAL TITORY ASSOCIATION, YOSEMITE NATIONAL PARK, CALIFORNIA. Prices include postage, insurance, and an proper items, California State Sales Tax 3%, plus 1% County Tax.

Adams' Guide to Yosemite Valley, Illustrated Auto Tour of Yosemite National Park - Ditton and McHenry Campsite Finder (Western) - Hartesveldt Climbers Guide to High Sierra - Sierra Club Devils Postpile National Monument - Hartesveldt Exploring Our National Parks and Monuments - Butcher (paper) Exploring Our National Parks and Monuments - Butcher (cloth) Going Light - With Backpack or Burro - Sierra Club Happy Isles Nature Center, Your Guide to - Hubbard Hartesveldt Actional Parks Story in Pictures - Story Hational Parks, The - What They Mean to You and Me - Tilden (cloth) Hational Parks, The - What They Mean to You and Me - Tilden (paper) Hature Trail - Inspiration Point Self-Guiding - Carpenter Hature Trail - Mariposa Grove Self Guiding - Wason Hacks & Minerals, How to Know Them - Pearl Horter Guide to John Muir Trail and High Sierra Region This is California - Obert Waterfalls, Famous, of the World - Brockman Osemite and the Sierra Nevada - Ansel Adams & John Muir Tosemite Trails & Tales - Taylor	\$1.65
Auto Tour of Yosemite National Park - Ditton and McHenry	60
Compare Finder (western) - Harresyeldt	3.25
Devils Postpile National Monument - Hartesveldt	.30
Exploring Our National Parks and Monuments - Butcher (paper)	3.75
Exploring Our National Parks and Monuments - Butcher (cloth)	5.40
Bashy Lies Notice Center Your Guide to Hubbard	20
National Park Story in Pictures - Story	.80
National Parks, The - What They Mean to You and Me - Tilden (cloth)	6.20
Mational Parks, The - What They Mean to You and Me - Tilden (paper)	1.15
Notice Troil - Inspiration Point Self-Guiding - Carpenter	20
Place Names of Yosemite Valley - Harteveldt	30
Bocks & Minerals, How to Know Them - Pearl	.65
Starr's Guide to John Muir Trail and High Sierra Region	2.25
This is California - Obert	8.00
remitte and the Sierra Nevada - Arcel Adams & John Muir	12.70
Tosemite Story, The - Scott	1.20
Yesemite Trails & Tales - Taylor	.90
ALCULIFE CONTRACTOR OF THE PROPERTY OF THE PRO	
Animal Tracks, Field Guide to - Murie Inds of Pacific States - Hoffman Inds, Western, Field Guide to - Peterson Inds of Yosemite - Stebbins Islaes of Yosemite National Park - Evans-Wallis, Mammals, Field Guide to - Burt and Grossenhelder Mammals of Yosemite National Park - Parker Leptiles and Amphibians of Yosemite National Park - Walker Survey of Sierra Nevada Bighorn - Jones	6.20
ards, Western, Field Guide to - Peterson	4.30
linds of Yosemite - Stebbins	.85
tishes of Yosemite National Park - Evans-Wallis.	.50
Administration of Versions National Park - Parker	4.30
Septiles and Amphibians of Yosemite National Park - Walker	.45
Survey of Sierra Nevada Bigharn - Jones	.60
AND FLOWERS	
Gradieaved Trees of Yosemite National Park - Brockman Cone-bearing Trees of Yosemite National Park - Cole Firm, Field Guide to - Cobb Gradieaved Yosemite, Guide to the - McFarland Wildflowers of the Sierra (80 color photos) - Hubbard Wildflowers, Western, Field Book of - Armstrong	45
sone-begring Trees of Yosemite National Park - Cole	.45
Field Guide to - Cobb	4.30
regular, Yosemite, Guide to the - McFarland	.45
Middlewers of the Sierra (80 color photos) - Hubbard	5 40
Thereto, resiers, resiers, residence of - Amstrong	0.40
DRY AND INDIANS	
Chest Mines of Yosemite - Hubbard (paper)	1.20
Post Mines of Yosemite - Hubbard (cloth)	3.00
seld, Guns and Ghost Towns - Chalfant	4.05
dians, Yosemite, Yesterday and Today - Godfrey	2.00
Material Culture - Barrett and Gifford (naper)	2.20
Miwak Material Culture - Barrett and Gifford (cloth)	3.25
Mother Lode Country, Guide to the - Brockman	.60
Years in Yosemite - Russell (page)	2.20
Teors in rosemite - Russell (Cloth)	6 20
widerness World of John Muir, The - Tegle	4.85
heat Mines of Yosemite - Hubbard (paper) but Mines of Yosemite - Hubbard (cloth) del Guns and Ghost Towns - Chalfont dians, Yosemite, Yesterday and Today - Godfrey ann Muir, Protector of the Wilds - Haines-Morrill limbk Material Culture - Barrett and Gifford (paper) limbk Material Culture - Barrett and Gifford (cloth) with the Country, Guide to the - Brockman O Years in Yosemite - Russell (cloth) limbk Mather of the National Parks - Shankland dierness World of John Muir, The - Teale limbk The Story of An Idea - Huth	.35
MAY AUD MADE	
AND MAIS	-
pologic Pilstory of Yosemite Valley (Prof. Paper 160) - Matthes	5.75
Start Comp Areas Porket Guide to - Clark	60
Sierra Comp Areas, Trail Guide to - Clark	1.15
emparable Valley, The - Matthes (paper)	2.15
pap of Yosemite National Park, Topographic - USGS	.60
but Country of Yosemite Packet Guide to Clark	60
Country of Yasemite, Trail Guide to - Clark	1.15
Boundary Country, Pocket Guide to - Clark	.60
cologic History of Yosemite Valley (Prof. Paper 160) - Matthes logy of Yosemite Valley, Brief Story of - Beatty of Sierra Camp Areas, Pocket Guide to - Clark ligh Sierra Camp Areas, Trail Guide to - Clark emparable Valley, The - Matthes (paper) of Yosemite National Park, Topographic - USGS of Yosemite National Park, Topographic, (geology story printed on back) of Country of Yosemite, Pocket Guide to - Clark of Boundary Country, Pocket Guide to - Clark of Boundary Country, Pocket Guide to - Clark of Boundary Country, Trail Guide to - Clark	1.15
MILDREN	
Day with Tupl, An Indian Boy of the Sierra - Hubbard (paper) Day with Tupl, An Indian Boy of the Sierra - Hubbard (cloth) Commal Friends of the Sierra - Hubbard (paper) Commal Friends of the Sierra - Hubbard (cloth) Hational Park Adventure - Hubbard (paper) Mational Park Adventure - Hubbard (cloth)	1.20
Day with Tupi, An Indian Boy of the Sierra - Hubbard (cloth)	3.00
Friends of the Serra - Hubbard (clark)	3.00
Netional Park Adventure - Hubbard (paper)	1.20
A Hational Park Adventure - Hubbard (cloth)	3.00

